Highway 40 Old Time Sunday Drive Rocklin to Donner Pass and Truckee - Skip the Freeway.

Our Old 40 Sunday Drive route has been set up in "legs" so that you can do any parts you want without having to do the whole. Each "leg" begins and ends at an easy to find location and each could make an interesting trip.

Leg 1: Rocklin to Old Town Auburn and the Auburn courthouse. Leg 2: Old Town Auburn to Colfax. Leg 3: Colfax to I-80 at Baxter Leg 4: Cisco Grove to Donner Summit/Truckee

GPS coordinates are in (parentheses). Mileage from the start of each leg is in [brackets]. Use the museum list if

you are interested in visiting the various historical societies and museums along the route. Their approximate locations are noted with "M's" on the maps here.



Leg 1: Rocklin to Old Town Auburn Leave I-80 at Rocklin Rd. which is exit 108 (38 47.260 121 13.323) Head north to Pacific Ave. [.8 mi] and turn right (38 47.457 121 14.144).

When you turn on Pacific Ave. you are on Old Highway 40. This starts the mileage at 0 for this leg. The route existed prior to 1928 but it was in 1928 that it received its designation as U.S. 40. It remained the main route over the Northern Sierra until the building of Interstate 80 in 1960. In previous incarnations the route, or parts of it, were the Victory Highway, the Lincoln Highway, the Dutch Flat Donner Lake Wagon road, or simply wagon train or commercial routes.

Pacific Ave. will become Taylor and you will stay on it until you almost reach Auburn.

Wise Powerhouse. Built in 1915. Still inside is the original turbine that was displayed at 1915 Panama



Pacific Exhibition. in San Francisco. See the 20 Mile Museum sign for its history.

Town of Loomis [3.0 mi] There are restaurants and art galleries in Loomis. Check out the city hall building (38 49.260 121 11.622). Griffith Quarry Historic Park [5.6] (38 51.067 121 09.849)

Just outside Auburn on Taylor Rd. you will come to Newcastle. You can turn off the old highway on to Old State Hwy [7.8 mi.] (38 52.475 121 08.273) just before the 1932 tunnel and drive through downtown Newcastle where you will find a delicatessen, art studios, the Cheese Shop and the Newcastle Packing Shed (small shops). This was the State highway before 1928. Afterwards Newcastle was bypassed.

Back on Taylor Rd. continue through the tunnel and stay on Taylor until it runs into Ophir Rd. and the Lincoln Highway [8.4 mi.] (38 52.753 121 7.575) Turn left on Lincoln Highway (Ophir Rd.).

P.G.& E. Wise Power House, below left. [10.2] Continue on The Lincoln Highway/Ophir Rd. which will sweep you on to I-80 just outside Auburn. The old route does not exist for just a short distance.

Immediately after entering the freeway, take the Maple St. exit [11.5]. You can go right immediately where you see the statue of the miner panning gold. In this part of historic downtown Auburn there are shops, restaurants and interesting things to see while walking around.



This brochure is published by the Donner Summit Historical Society @ 2015P.O. 1 Norden, CA 95724 Soda Springs, CA www.donnersummithistoricalsociety.org nfo@donnersummithistoricalsociety.org



Leg 2: Old Town Auburn to Colfax

Maple Street is also a good place to start your trip on Old 40 so this will begin Leg 2 with the mileage starting at 0 again at Maple and Lincoln Way, the Maple St. exit from I-80 where the statue is.

HISTORIC

US 40

Head up the hill on Maple St. from the Maple St. exit. The historic courthouse (38 53.818 121 04.587) is on the right after you turn right at the corner on to Auburn-Folsom Rd.

It was built in the early 1900's. Inside there is a small free museum on the first floor.

Outside the courthouse note the structure at the Lincoln Way intersection in front of the museum. This used to be a water fountain that could serve two horses at once and sat in the intersection.

From the courthouse, go left at the light, Lincoln Way. Follow Lincoln Way turning left on "High St" which is still Lincoln Way and then in one block bear right at the "Y" at the clock tower. (38. 53.918 121 04.215). You are in modern downtown Auburn with more shops and restaurants.

The California Welcome Ctr. is at 1103 High St. 530-887-2111 www.visitplacer.com (hours: M-S 9:30-4:30 Sunday 11-4:30). There is lots of information there.

Follow Lincoln Way to the end of the downtown and it will bear left and run into El Dorado.

Turn right and you will immediately go under the railroad. The old RR station to the right on the other side of the tracks is the current Chamber of Commerce.

Paul, The Barber

LEEFES Moodlelling Sinie Segur

MEN WOMEN CHILDR

😭 BEFRD 🗐

(Roseville) Rocklin

I-80

oomis

Emerging from the underpass on El Dorado, turn left at the signal and continue on Lincoln Way.

Stay on Lincoln Way past the Foresthill Rd. intersection (the signal) and I-80 overpass [2.4 miles from the courthouse]. Here there are fast food restaurants, gas stations, a supermarket, and stores.

You can turn right at the signal, Foresthill Rd. The road will take you on a nice side trip to Foresthill, Michigan Bluff, Gold Rush town sites and lots of roads for exploring (including the most northern stand of Giant Sequoias in the State). Foresthill, 15 miles away, also has a small museum.

Instead of turning at Foreshill Rd., just after the fast food restaurants on Lincoln Way you will pass Lou La Bonte's restaurant which has a collection of historical photographs, and Ikeda's Fruit Stand which has great produce and pies, among other things.


Continuing with our route, stay on Lincoln Way until you go left on Bowman Undercross Rd. [3.1]


Go right after the overpass on Bowman Rd. Here you will see Machado's Produce Stand off to the left. [3.3 miles from the courthouse]

As you continue Old 40 meandered back and forth across and along the I-80 route but you will stay on the north side on Bowman Rd.

Turn right at the intersection with Dry Creek Rd. [5.2] (It's Dry Creek going left and Lake Arthur Rd. going right). You will pass Lake Arthur dam, built in 1909.

In Clipper Gap [6.5] just east of Lake Arthur, there is a motor court and gas station from the US 40 era. Just east there is a large two story home which was the superintendent's home when there was a blasting powder factory at





Turn right at the next signal. Continue to the Clipper Gap/Placer Hills overpass/exit (exit 125). (38 58.227 121 01.150). At the intersection with Placer Hills Rd., cross the freeway to Applegate Rd. and go left. You will be passing Lake Theodore. You are on the south side of the freeway.

At Applegate [9.3] look to the left and you'll see a classic bungalow style motel, the Applegate Motel.

At the Heather Glen overpass, exit 129, [11,1] (39) 01.134 120 58.986) Old 40 again meandered along the now I-80 route but you will stay south of the freeway on Applegate. Continue until Applegate crosses the freeway and bear right. You will be on Giesendorfer Rd. On the way along Applegate keep your eyes out for the railroad underpass dated 1927.

U.S. 40 continued to meander along the I-80 route here and cannot be followed exactly. The easiest thing to do is continue on Giesendorfer to where it ends at W. Paoli. You will go past the Weimar Institute. [12.4]. (39 2.088 120 58.527) It was a tuberculosis Sanitarium in 1919.

Go right to go over the freeway and turn left immediately (this is also the W. Paoli Ln. exit 130). Take the first hard left to stay on Paoli Ln, and follow that the very short distance to Ponderosa Way. [12.7] (39 02.118 120 58.347). Go left.

You are now headed for historic Colfax. Ponderosa Way becomes Canvon Wy. Take Canvon Wy. to the Colfax overpass, exit 135 (also highway 174) [17.5 from Auburn or 4.9 from exit 130] (39 05.744 120 56.956) and go left turning right on S. Auburn St. just across the overpass.

Follow South Auburn St. veering left and down the hill to downtown Colfax [18.1].

Colfax is named after the 17th vice president of the United States, Schuyler Colfax. There's a statue in the plaza by the historical society. Enjoy historic downtown Colfax where you will find shops, restaurants, and the Colfax Historical Society/museum in the current train station (39 06.307 120 57.002) across the street from the historic Colfax Hotel.

There are public restrooms at the old train station now called Colfax Junction, which also has shops and a candy

store. Colfax Junction is across the street from the downtown stores.

🚵 Leg 3: Colfax to Baxter & I-80

Colfax is exit 135. Here we will reset the mileage to 0. Head east on Main St. to

Highway 174 and turn left when Main St. dead ends. [.3 miles from downtown Colfax at Main St. and Grass Valley Rd.]

You will now follow Rollins Lake Rd.

Stop and see the Cape Horn Promontory View next to the Red Frog M Bar. [0.6 miles from Colfax] Cape Horn is famous because Chinese workers cut the rail bed into an almost perpendicular face. They did not hang by baskets, however, as the sign says.

> eimar Stay on Rollins Lake Rd veering right when Hwy 174 goes left.

If the lake level is down when you get to the Rollins Lake Bridge you may be able to see some cabin floor slabs along old Red Dog Rd. just south of Rollins Lake . You may also see a concrete highway bridge which is usually submerged. If you want a nice stopping point, stop at Rollins Lake at the Long Ravine Resort. Turn on You Bet Rd. Here there is a store, campgrounds, picnicking, swimming, boating, duck feeding, etc. for a \$6.50 day use fee.

Stay on Rollins Lake Rd. unless you'd like a side trip along the even older Victory highway route, the Norton Grade Rd. (39 07.263 120 56.835).

This is a scenic but curvy 3.8 miles and will bring you back to Old 40 at the Magra Rd. I-80 exit. (39 08.872 120 54.521)

As you continue on Rollins Lake Rd. you will come to an overpass [5.3] Dutch Flat (Secret Town Rollins Lake Rd. exit 140) on I-80. Cross the overpass and

Rd.

freeway on the continue on Magra until you cross the freeway and turn right. This is Gold Run Rd. [9.3miles from Colfax]

Baxter

Magr Stay on Gold Run Rd. for .4 miles and then turn left on to Lincoln Rd. [9.7] (39 10.505 120 51.499) Just across the railroad tracks turn right on Lincoln. You cannot follow the oldest part of the route because it runs into private property.

Turn left on Ridge Rd. [11.3] unless you make the side trip to the Monte Vista Inn (.1 mile to the right).

The Monte Vista Inn is at the Dutch Flat exit 145 (39 11.410 120 49.893)

Going left at the intersection [11.3] of Gold Run Rd. and Ridge Rd., not going to the Monte Vista Inn, you are heading towards the Dutch Flat turnoff [11.5].



A visit to Dutch Flat [12.6] is worth it to see its historic "downtown," general store, old hotel, and museum run by the Golden Drift Historical Society. You can continue through Dutch Flat to get back to the Highway 40 route (2 mile loop) or your can retrace your steps to the turnoff from Ridge Rd.


Back at Ridge Rd. [14.1 from Auburn], however you have gotten back to it (through Dutch Flat or retracing your route), turn left.



While you are traveling Scenic Highway 40, explore the 20 Mile Museum.

Extending from Auburn to Truckee on Old Highway 40 the 20 mile museum consists of dozens of interpretive signs. Each sign highlights the history, displays historical photographs and quotes, tells a good story, and lists activities for the location.

You can download a brochure, just the text, or see the signs at www.donnersummithistoricalsociety.org. You can pick up a brochure if come into the Historical Society in downtown Soda Springs at the Soda Springs exit from I-80. You will find the Society at the blinking light. The brochure is also at the visitors' centers in Truckee and Auburn and at the State Park in Truckee at Donner Lake.



Stay on Ridge Rd. (this is the route from 1914-1928) going past Lake Alta and you will run into the freeway (Alta exit 146) but you want to turn left just prior, on Alta

T TRAFFICATION OF T

Bonnynook Rd. [14.2] Alta Bonnynook Rd. will lead you to Alta [14.5], just over the railroad tracks in Alta. Continue on Alta Bonnynook. Turn left onto Baxter Rd. [16]. You will come to Baxter which will lead you to the freeway [16.6]. Baxter overpass (exit 148B): (39 12.429 120 48.639)

The Old route 40 meandered along the I-80 route until Cisco

Grove. You will stay on the freeway over the hill past Blue Canyon, Nyack, Site of Nyack Lodge (there is a view spot north side of freeway), Laing's Crossing, Emigrant Gap, and the turnoff for Highway 20.

At Eagle Lakes exit you can pull off the freeway. In between the west and eastbound routes, along the river, is a stretch of Old 40. Fishermen and picnickers stop here. Take the dirt road on the south side and take the right turn just up the hill and you will find yourself on the earlier Lincoln Highway.

Imagine yourself traveling it in an old Model T. You can follow that up to the railroad tracks but on the other side of the tracks the Lincoln Highway route disappears into private property. There are two 20 Mile Museum signs at the Eagle Lakes exit north of the freeway and around the corner.

On the north side of the freeway is Red Mountain which was an island in the pacific 65 million years ago. At the top is an old stone house used as a railroad lookout to



check for fires in snowsheds. There is a pectacular 360 degree view but the road p from Indian Springs campground is very steep and rough. The hike is 3 miles but goes up 2000 feet.

There is no connection to Cisco on Old 40 so you must get back on the freeway.

Leg 4: Cisco Grove to Donner Summit & Truckee

At Cisco Grove exit the freeway (exit 165), 16 miles from Baxter, and turn left to cross the overpass. We'll start leg 4 here at 0 miles. Cisco was the end of the line for the

railroad while the Summit tun-Dis-10 Main with Hone as in case of nels were being dug. Behind the Cisco gas station and

up the hill

was a bustling town. Today there is nothing left. Later, the lower portion of Cisco became a ski center where the Auburn Ski Club was headquartered until I-80 took the land and the club moved to Boreal. Just over the overpass is Cisco Gould Park which has restrooms.

Turn right on Hampshire Rocks Rd. (Old 40 and Donner Pass Rd) and head to Big Bend (2 miles from Cisco). Just after the turn you will see some stone buildings on the left (above), the old Forest Gift Shop dating from the 1930's. The buildings now belong to Placer County. If you look closely on both sides of the road as you go towards Big



Bend, you will see the remnants of old building foundations (above) dating from when Highway 40 was the main route. There were inns, gas stations, and restaurants – all gone now.

As you drive along from now on, you will come across more of the 20 Mile Museum interpretive signs.

As you go under east bound lanes of I-80 look to the right along the river and you see the original Lincoln Highway, the first transcontinental highway. At Big Bend [1.8] there is a fire station with commemorative markers. Across the street and behind the garage is a Lincoln High way marker and a short stretch of the old highway to walk. You can also take a nice walk out of Big Bend across from the fire station and a bit west. You will walk along the river on the old Lincoln Highway. Look at the old stone houses, the river, the forest, and old bridge abutments

Big Bend was the "bend" in the river where wagon trains rested and one of the first white babies was born (1844). There are rust marks from wagon wheels still on rocks nearby. Later there were inns and a gas station.

Up the road from Big Bend is the Loch Leven Lakes trailhead [1.9]. There are restrooms at this very popular hiking spot.

Rainbow Tavern and Lodge (below) [2.3 miles from Cisco]. Here is good food, a classic lodge from 1927, and historical photographs. (39 18.612 120 30.554)



Continue to Kingvale [5.7 miles from Cisco], Pla-Vada [6.1], and Soda Springs [9.3].

In Soda Springs [2.4 miles from Kingvale and 9 miles from Cisco] are the Soda Springs Store, Donner Summit Lodge (meals), and the Donner Summit **I-80** Historical Society (DSHS) [9.5 from Cisco and .8 miles from the Soda Springs exit.]

on Soda Springs Rd. A side trip from Soda Springs Lakes (old Ice Lakes) in will take you to the Serene 2.1 miles. Ice harvesting was done on the lakes years until it was realized that the there for a few snowfall made it just too hard. You 35 foot average can read about the history there.

Back on Old 40 leaving Soda Springs, you are going east heading up to the Summit. Look to the right and admire Van Norden Meadow, or Summit Valley (far right panel bottom), the route of the wagon trains and the source of the Yuba River. Native Americans used the valley for thousands of years leaving behind grinding rocks, metates, and cupules. 11.8 miles from **Baxter** Cisco and 2.3 miles from the DSHS is

the Sugar Bowl lookout. Donner Pass is 12.6 miles from Cisco and 3.3 miles from DSHS.

At the Pass you are at 7135 feet. There are great hiking opportunities here. Pick up information at the Historical Society in Soda Springs. If you like hiking pick up the "Historical Hikes of Donner Summit" brochure.

Across from Donner Ski Ranch there are two 20 Mile Museum signs and the portal to Tunnel 6 (left) carved out of the Sierra granite in 1868 by Chinese workers. It is one of 15 Sierra tunnels of the transcontinental railroad.



The Chinese worked from both ends at once and from the inside out as well, via a shaft down the center.

Cisco

At 3.1 miles from DSHS look to the right and see the creative rock sculptures next to the house. (39 19.027 120 19.704)

Continuing over the Pass, admire the view of Old 40 - Donner Pass Rd.



Donner Lake and head for the visitors' parking at Donner Summit (Rainbow) Bridge [13.1 from Cisco and 3.7 miles from DSHS1.

Donner Pass is unique. It is historically the most important square mile in the State. Standing on Donner Pass you see where the Native Americans crossed for thousands of years moving from summer to winter grounds. It's the site of the first wagon train crossing, the Stephens-Murphy-Townsend Party in 1844 (led by 80 year old Caleb Greenwood). The peak immediately north of the bridge is named for Elisha Stephens of that party. The remnants of the Donner Party crossed in 1846 and Mt. Donner, immediately south is named for them. The peak immediately east of Stephens is Stewart Peak, named for the George Stewart who wrote so many books** about Donner Summit and Highway 40.

The first formal road crossed the Pass here followed by

Museums Along Highway 40

Sierra Nevada Virtual Museum Sierra College 5000 Rocklin Road, LRC 442 Rocklin, CA 95677 http://www.sierranevadavirtualmuseum.com

Roseville Historical Society 557 Lincoln St. Roseville, CA 95678 (916) 773-3003 www.rosevillehistorical.org

Roseville Telephone Museum 106 Vernon Street Roseville, CA - 95678 916-786 1621 rosevilletelephonemuseum.org

Maidu Interpretive Center 1970 Johnson Ranch Drive Roseville, CA 95661 916 774-5934 www.roseville.ca.us/indianmuseun

Roseville Fire Museum 400 Lincoln St. Roseville 916-538-1809

Rocklin History Museum 3895 Rocklin Rd. Rocklin 916-624-3464 916-786-1621 www.rocklinhistory.org

Friends of Griffith Quarry Taylor & Rock Springs Rd. Penryn, CA 95663-0326 916-889-6500

Loomis Basin Historical Society Loomis, CA 95659-2195 916-652-7844 www.ppgn.com

Joss House Museum and Chinese History Center 200 Sacramento Auburn, CA 95603 530-823-0373

Placer County Historical Society P.O. 5643 Auburn, CA 95604 www.placercountyhistoricalsociety.org

Lincoln Area Archives Museum 640 5th St. Lincoln 916-645-3800

Bernhard Museum 291 Auburn-Folsom Rd. Auburn 530-889-6500

Placer Co. Museum Auburn Courthouse 101 Maple St., Auburn, CA 95603 http://www.placer.ca.gov/departments/ facility/museums 530-889-6500 Gold Country Medical History Museum 219-100 Maple St. Auburn 530-887-1915

Gold Country Museum 601 Lincoln Way Auburn 530-889-6500





the first transcontinental railroad (Mt. Judah, just north is named for Theodore Judah who designed the route – and it makes a great hike). The first transcontinental highway, the Lincoln Highway, followed in 1913. The first transcontinental air route went overhead. There are also a gas pipeline and fiber optic cable that cross the Summit here in modern times.

You can see walkable traces of the Lincoln Highway and Dutch Flat Donner Lake Wagon Rd. Note the interpretive signs on the bridge and in the parking lot. Watch the rock climbers, extreme snowboarders, and lunatics on bungie cords. Look for the historic China Wall [13.3 miles from Cisco and 3.9 miles from DSHS] built by the Chinese workers in 1867 (39 19.052 120 19.226), the Native American petroglyphs, the snowsheds, and the original transcontinental railroad tunnel #6.

The last four have interpretive signs as does Rainbow Bridge. Hike across the rock faces looking for petroglyphs which are thousands of years old. Walk up

big Bend

to the China Wall and imagine splitting the rocks and stacking them. See if you can see tool and drill marks.

M

Continuing on Old 40 you are heading for Truckee. At 6.1 miles from the DSHS and 15.6 from Cisco is the West End Beach of Donner Lake, a good place for picnicking, boating, swimming, and playing in the playground.

At 9.3 miles from DSHS and 15.8 from Cisco you will come to the Donner State park which has a museum with bookstore, beach, and campground.

Historic Downtown Truckee is 12 miles from DSHS and 21.5 from Cisco. In Truckee you will find all the conveniences of modern life: fast food, supermarkets, restaurants, and shops. In the historic downtown you will also find the visitors' center in the train station, the

**Stewart's books: Ordeal by Hunger (Donner party), Donner Pass, Names on the Land - A Historical Account of Place-Naming in the United States, The California Trail, Storm, Fire, U.S. 40, Earth Abides, and more.

(Truckee)

The old Lincoln Hwy on Donner Summit cutting

across the face of the granite. You can walk it.

Truckee Donner Historical Society at the old jail on

Jibboom St. and a small railroad museum next to the

At the Bookshelf at Hooligan Rock at 11310 Donner

Pass Rd. before you get to downtown Truckee, you will

around, explore, and get some refreshments.

Rainbow Bridge

find a fine selection of local books.

I-80

Soda Springs

Consult Museum List

train station. Downtown Truckee is a nice stop to walk




Truckee Donner Railroad Society Little red caboose next to the train station Truckee, CA 96160

Truckee-Donner Historical Society Jibboom Str. downtown Truckee truckeehistory.org (530) 582-0893

Newcastle Portuguese Hall 690 Taylor Rd.Newcastle, CA 95658 530-885-9113

Lincoln Highway Association Fair Oaks, CA 95628-2554 (916) 962-1428 www.lincolnhwy.org



Old Time Sunday Drive Rocklin to Donner Pass & Truckee

Think back to Grandma and Grandpa. Think back to the old days when cars had lots of chrome and huge tail fins. Water bags hung from their fronts for the radiators. Burns and Allen or Jack Benny and Rochester were on the radio. There were Burma Shave signs along the roads and lots of billboards. There was plenty of time to read them too because traffic went more slowly. There were roadhouses and fruit markets and meat markets. There were even service stations with real service and air!

Take an old time Sunday drive at slow speed along Old Highway 40 from Rocklin to Truckee.

And be sure to take Grandma and Grandpa!

Old Time **Sunday Drive Hwy 40 Scenic Byway**



INCOLN

Foresthill Divide Historical Society www.foresthillhistory.org 530-367-3998

Colfax RR Museum 99 Railroad Ave. P.O. Box 185 Colfax, CA 95713-0185 530-389-2549 http://www.foothill.net/colfax/history/

Golden Drift Historical Society 32820 Main St Dutch Flat, CA 95714 (530) 389-2126

Western Ski Sport Museum Boreal exit from I-80 530-426-3313